
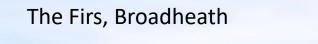
# Sir Edward Elgar –

# The Elgar Route, Worcestershire

Auriol Ainley The Third Age Trust, London Pershore & District U3A

June 2020





California and





#### Hire A Morgan Sports Car And Tour The Elgar Koute in Style

Getting behind the wheel of a Morgan sports car is an exhilarating feeling, each journey is an adventure and an unforgettable experience that can be shared or enjoyed on your own. A self-drive Morgan hire car is a unique opportunity to sample the delights of a Morgan sports car whilst taking in the surrounding area. Hire for half a day, or opt for even longer to explore the Elgar Route and the magnificent scenery across The Malverns.

#### Discover more at www.morgan-motor.co.uk/hire

Contact Details contact@morgan-motor.co.uk 01684 573104

> Visit our website to view the Google map: VisitTheMalverns.org/ElgarRoute

Malvern Tourist Information Centre Telephone: 01684 892289 Email: Info@VisitTheMalverns.org

worcestershire

#### In the footsteps of Elgar Three walks mapping Elgar's life.

#### **Q** Walk 1

**Great Malvern to Worcestershire Beacon via St Ann's Well** Start from the statue of Elgar located on Belle Vue Island in the centre of Great Malvern. Cross the main A449 road and head left up to Rose Bank Gardens and follow the wall to the right and up the '99' steps. Follow signs onto the Hills signposted St Ann's Well. Walk behind the café and follow the stone path climbing up to a main path running along the side of Sugarloaf hill heading southward towards the Worcestershire Beacon past the circular stone marker following the stone path to the summit.



### **Walk 2**

The Firs: Elgar's Birthplace to centre of Worcester Leave The Firs car park and follow the bridle path across farmland towards Oldbury Grange and Worcester. Join Oldbury Road, continue to the T-junction, turn left onto Henwick Road and immediately right onto Hylton Road before crossing the river using Sabrina footbridge. From Deansway walk along the river to Worcester Cathedral and other city centre locations.



## **Q** Walk 3

#### British Camp car park to St Wulstan's Church and Elgar graves


This walk starts at British Camp Car Park. Cross the A449 go past the Malvern Hills Hotel on to Jubilee Drive and follow the path above the road behind Wynds Point then taking the path above Blackhill car park. The easier access route flattens out and at the junction of multiple paths follow the right hand path heading east down the side of the hill, staying on right descending to Holywell Road and the junction with A449 Wells Road. Cross and turn right and follow the pavement down the St Wulstan's Church where the Elgar family graves are located. This walk takes around 1 hour. Care should be taken in wet conditions as certain parts can be slippery. An alternative, or return route, is to walk direct from the British Camp car park taking the pavement alongside the A449 to the church.

> Beacon or British Carif

Malvern.

## тые Elgar Кочте

Explore the places which inspired some of Sir Edward Elgars greatest works with this driving, walking and cycling route.



VisitTheMalverns.org/ElgarRoute







rard Elgar (1857 - 1934) ded as one of the world's st composers. The inspiration e of his greatest works came orcester and the Malvern Hills. the Elgar Route signposts to short tour through Elgar's life.

irs: Elgar's Birthplace, Lower eath as born at The Firs on 2 June 1857.

h he lived here for just two years d the area and when he was made et he called himself Edward Elgar dheath. The cottage became um dedicated to Elgar's work ig his death, on his instruction. is managed by the National Trust.

Malvern Centre and St. Ann's

ding on the corner of Church nd Grange Road (Connells) is ormer Gentleman's Club. In Grange ands Malvern Theatres, where Elgar George Bernard Shaw found the Festival in 1929.

Museum, in The Priory use, was the workplace of notable t Troyte Griffith, the inspiration ma No. 7. During Elgar's time St. ell was once renowned for its virtues.

the landmark that provided inspiration to Elgar. The main

**Vorcestershire Beacon** highest point of the Hills (1395 t or 425 metres).

vern Hills

are:

**Vyche** Cutting kes its name from an ancient way that crossed the hills at this nt en route from Droitwich to th Wales.

() 5. Jubilee Drive South of the Wyche Cutting on the west side of the hills. Constructed to commemorate Queen Victoria's 1887 Golden Jubilee.

> () 6. Herefordshire Beacon (British Camp) The inspiration for Elgar's cantata of 1898, 'Caractacus' and is one of the largest ancient British camps in the country.

7. St. Wulstan's Church The burial place of Lady Elgar (1920), Elgar (1934) and their daughter Carice Elgar Blake (1970). Built in 1862 and found just below the Worcester-Ledbury Road at Little Malvern.

8. Craeg Lea, 86 Wells Road (no public access-private residence) Home of the Elgar's from 1899 until 1904 and an anagram of their names. Numerous works including 'The Apostles' and 'Pomp and Circumstance Marches 1 and 2' were composed from the first floor study.

9. Upton upon Severn Elgar regularly took bike rides to this attractive riverside town where there is now a Heritage Centre in the base of the famous 'Pepperpot'.

10. Napleton Grange (no public access-private residence) Home of Elgar from 1923 to 1927 and where the 'Civic Fanfare' was composed. Whilst living here Elgar was appointed Master of the King's Music in 1924.



Bransford

Malvern

acg Len

St Walston's

church

Morcestershie

0

Beacon

Malvern

8

6

Herefordshire

Beacon

0

Wer Tere



